PLAN HILLCREST

Hillcrest FPA

Discussion Draft Overview



Introductions



Shannon Mulderig Senior Planner City of San Diego <u>SLMulderig@sandiego.gov</u>



Claudia Brizuela Senior Traffic Engineer City of San Diego <u>CBrizuela@sandiego.gov</u>





2 Discussion Draft Overview

- **3** Timeline & Next Steps
- 4 Feedback





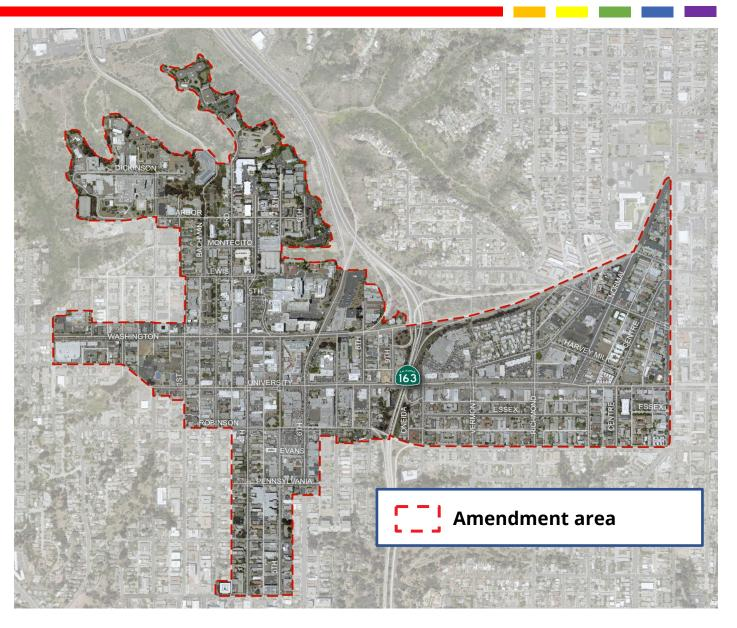
Introduction & Background



Plan Hillcrest Overview

- Amend the Uptown Community Plan (2016)
- Address the broader Hillcrest Neighborhood
- Identify housing opportunities, and mobility/public space enhancements that connect the community

SD HILLCREST

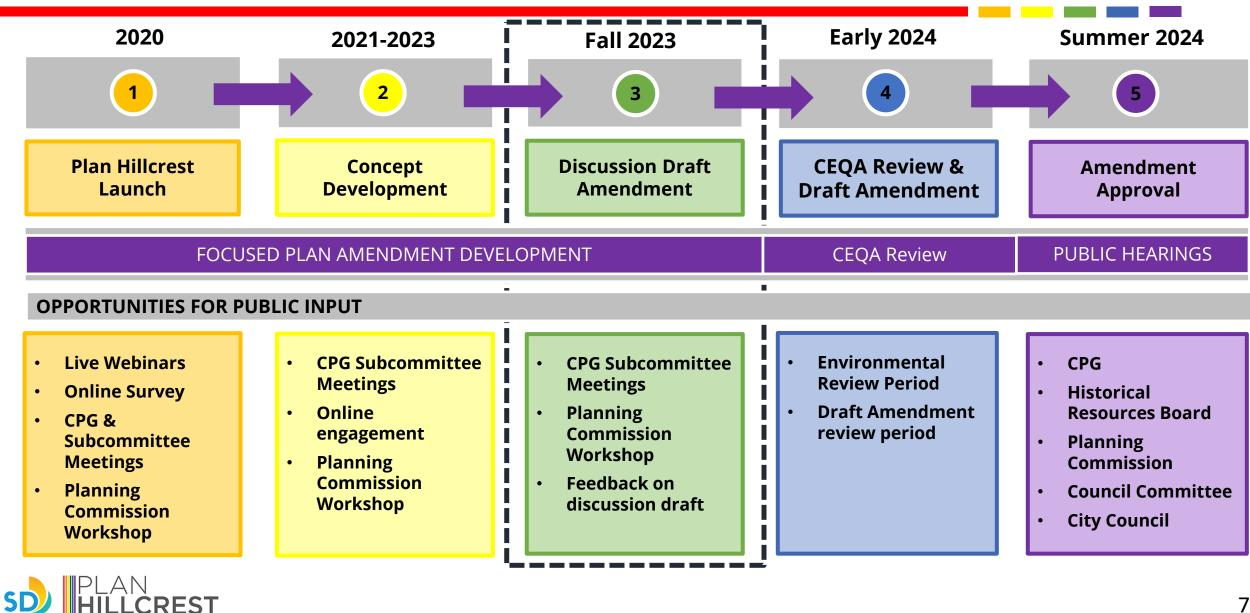


Hillcrest Focused Plan Amendment Objectives

SD PLAN HILLCREST


Celebrate the Legacy of the LGBTQ+ Community	Create Public Spaces & Parks	Strengthen Connections	Support Local Business	Address Housing Needs
Preserve historical resources and create inclusive spaces	Connect people to businesses, services, and places to recreate	Make it easier to move around and access	Ensure a thriving and sustainable business district	Increase housing opportunities near transit

Plan Hillcrest Timeline



Download the Discussion Draft

Download: PlanHillcrest.org



Main Updates:

- ✓ Land Use
- ✓ Mobility
- ✓ Urban Design
- Implementation
- ✓ LGBTQ+ Culture

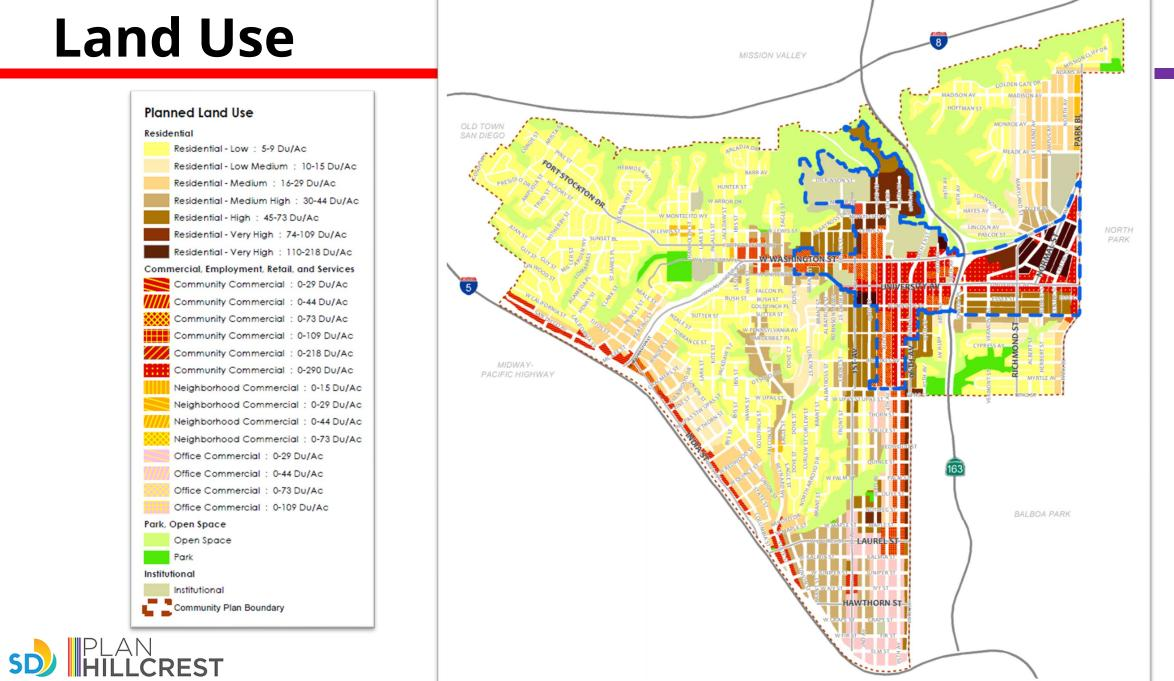
Minor Updates:

- ✓ Economic Prosperity
- Public Facilities, Services & Safety
- ✓ Recreation
- ✓ Conservation
- ✓ Noise
- Historic Preservation

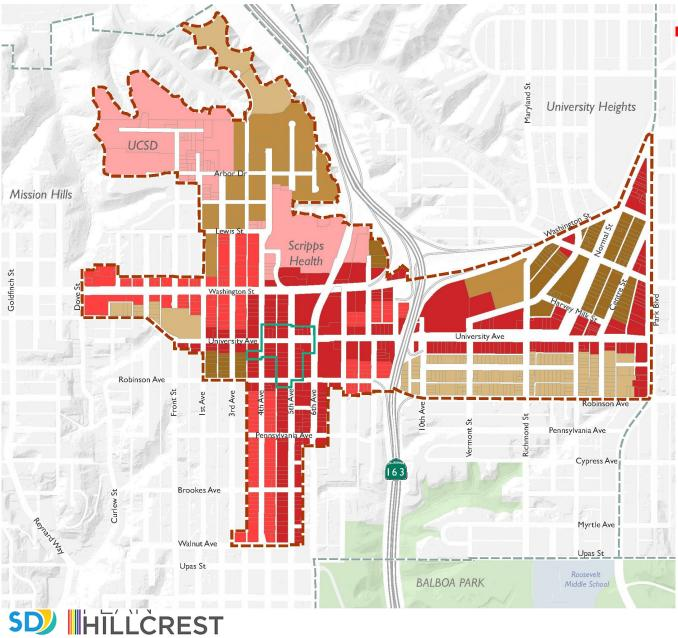


Land Use

Land Use



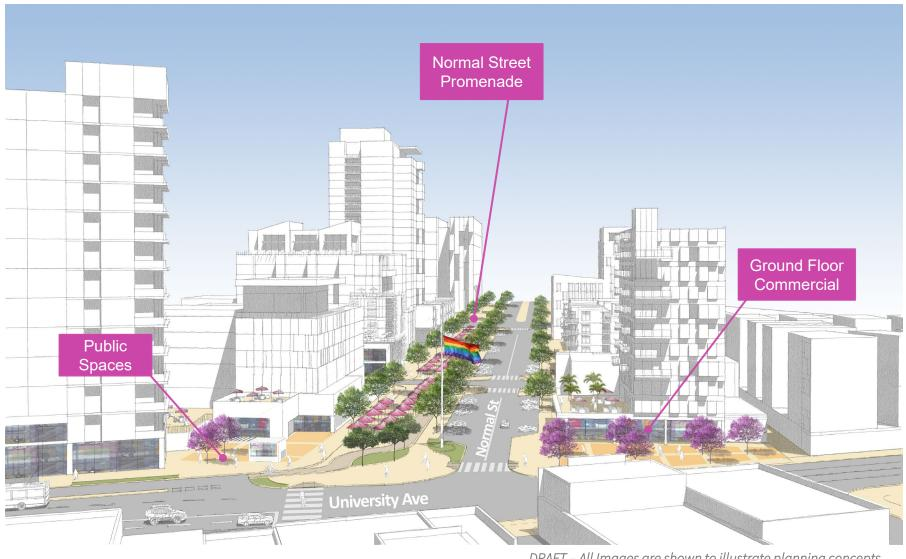
Proposed FPA Zoning



Zones	Height Limit	Maximum Permitted Density	Floor Area Ratio (FAR)
RM 3-9	60'	73 du/acre	2.7 FAR
RM 4-10	FAR based height limit	109 du/acre	3.6 FAR
RM 4-11	FAR based height limit	218 du/acre	7.2 FAR
CC 3-8	100'	73 du/acre	2.0 FAR (up to 4.5 FAR with mixed use bonus)
*CC 3-10	FAR based height limit	218 du/acre	3.0 FAR (up to 7.5 FAR with mixed use bonus)
*CC 3-11	FAR based height limit	290 du/acre	4.0 FAR (up to 8.0 FAR with mixed use bonus)

*New base zones proposed by the Hillcrest Focused Plan Amendment

Normal Street - View looking North from University Avenue.



SD PLAN HILLCREST

DRAFT – All Images are shown to illustrate planning concepts only and do not represent a design, project or land use proposal

Mobility

11

UnionBank

ES HOURS

WAY

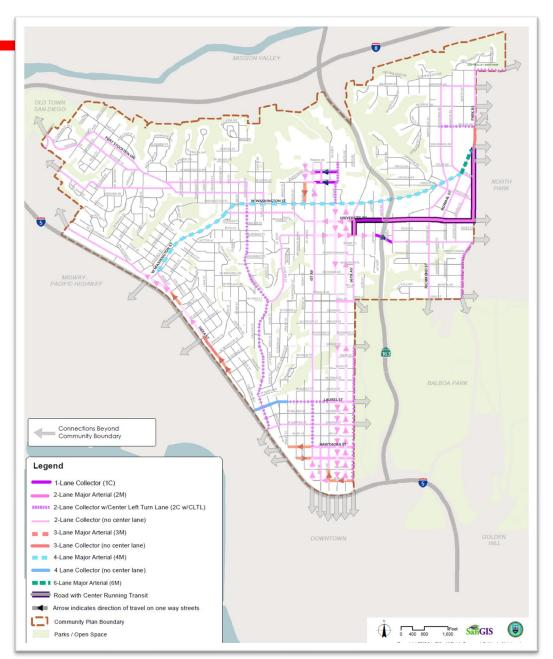
D

OBILE DEVICE.

Mobility

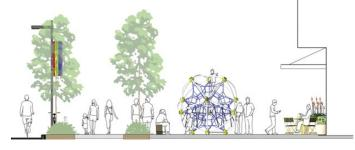
SD) PLAN HILLCREST

- Build off existing multimodal connections
- Pedestrian, bicycle, and transit improvements
- ✓ Promote accessible travel



Recommended Pedestrian Enhancements

Promenades





Curb Extension / Bulbouts



Pedestrian Refuge



SD PLAN HILLCREST



Continental Crosswalks

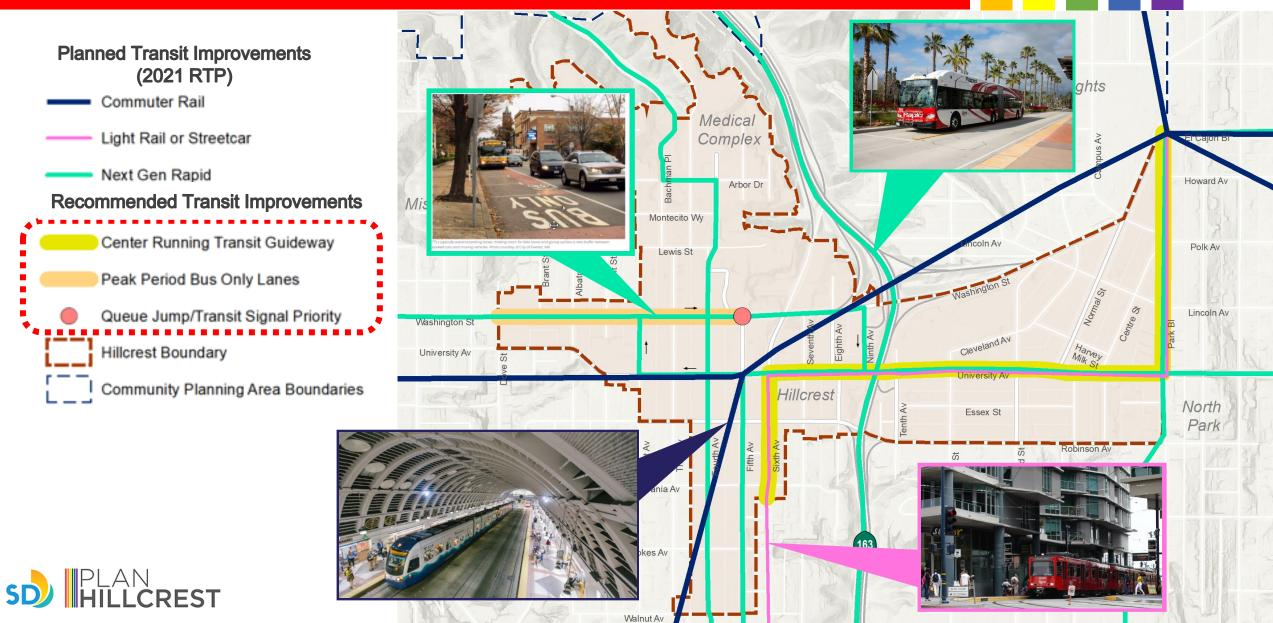




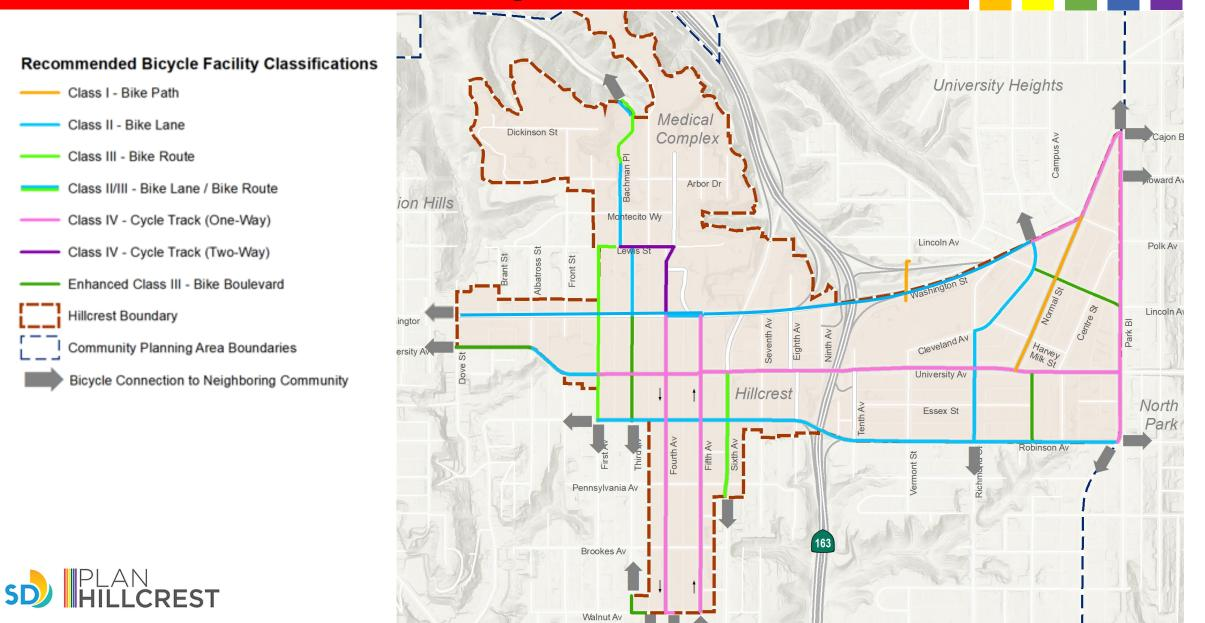


Pedestrian Countdown

Recommended Transit Network

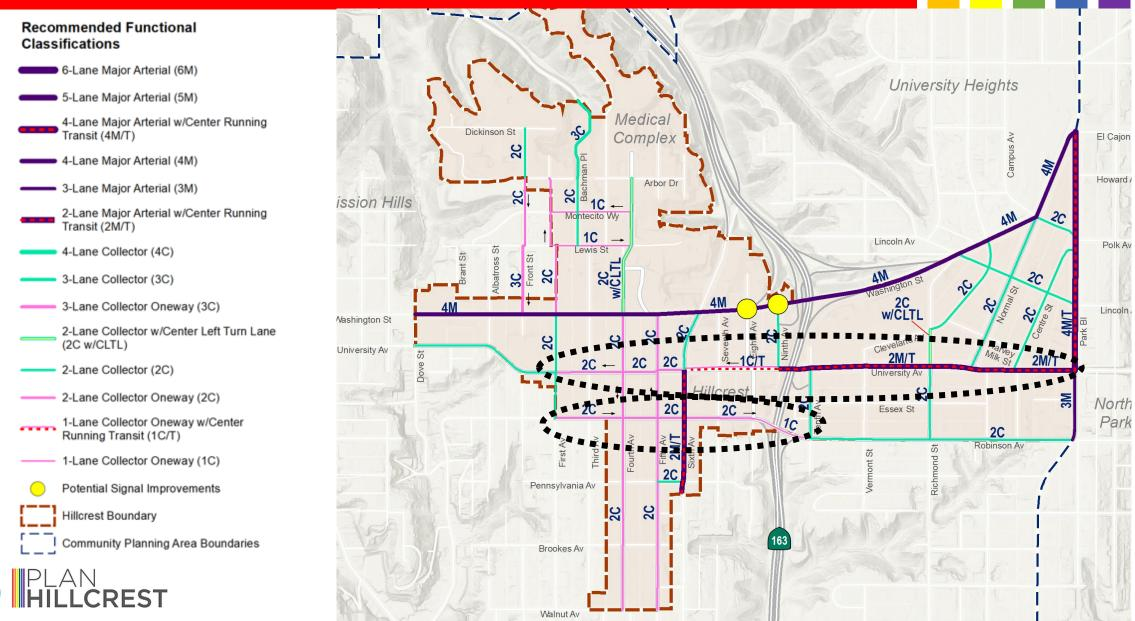


Recommended Bicycle Network

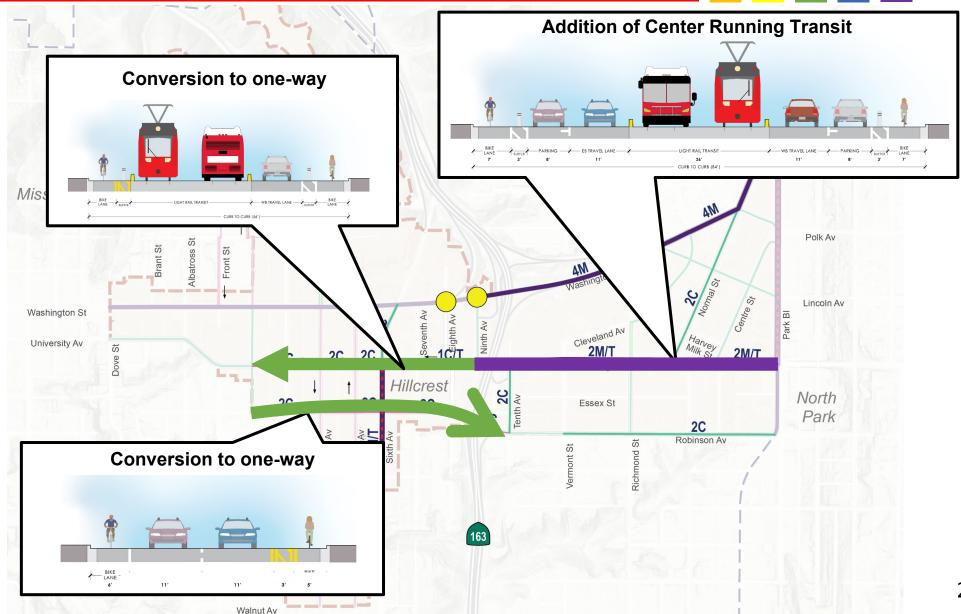


Recommended Vehicular Network

SD

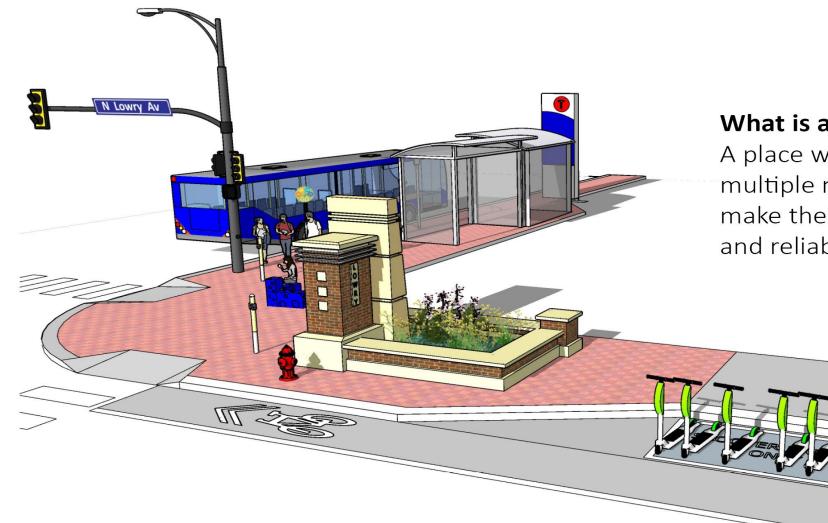


Recommended Vehicular Network





Mobility Hub Concepts



What is a Mobility Hub?

A place where people can connect to multiple modes of transportation to make their trip as safe, convenient and reliable as possible.

Advantages of the Recommended Network

- ✓ Transit priority on Washington Street, Sixth Avenue, University Avenue, and Park Boulevard
- ✓ One-way couplet on University Avenue and Robinson
- ✓ Maintains access to/from Fire Station No 5 and hospitals
- ✓ Accommodates all users
- ✓ Planning for increased transit, bicycle and pedestrian use



Urban Design

BO beau

HOUSE

P.J.J.

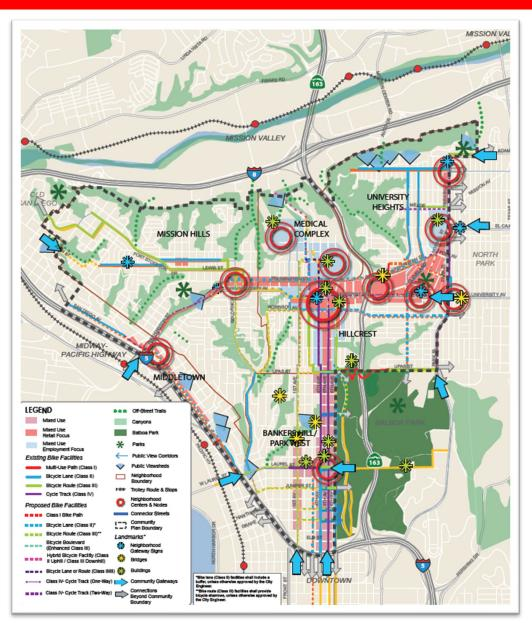
Urban Design

✓ Promenades

✓ Urban Parkways

✓ Public Spaces











LGBTQ+ Culture

LGBTQ+ Culture

NEW CHAPTER

- ✓ History & Culture
- ✓ Outreach & Stories
- ✓ Interpretive Elements
- ✓ Walking Corridor Map
- ✓ Policies

Source: sol Deco Pride Sol Deco Pride		The second sec
	5.1	HISTORY + CULTURAL
	5.2	OUTREACH + STORIES
	5.3	INTERPRETIVE ELEMENTS
	5.4	WALKING CORRIDOR MAP + SITES
	5.5	POLICY

Hillcrest LGBTQ+ Cultural District

- A center for community organization and LGBTQ+ activism
- Elevate the voices of under-represented and under-valued populations and organizations
- Spirit of pride and solidarity in our community

SD) PLAN

• Safe spaces for the LGBTQ+ community to gather and express itself freely.



Interpretive Elements Examples

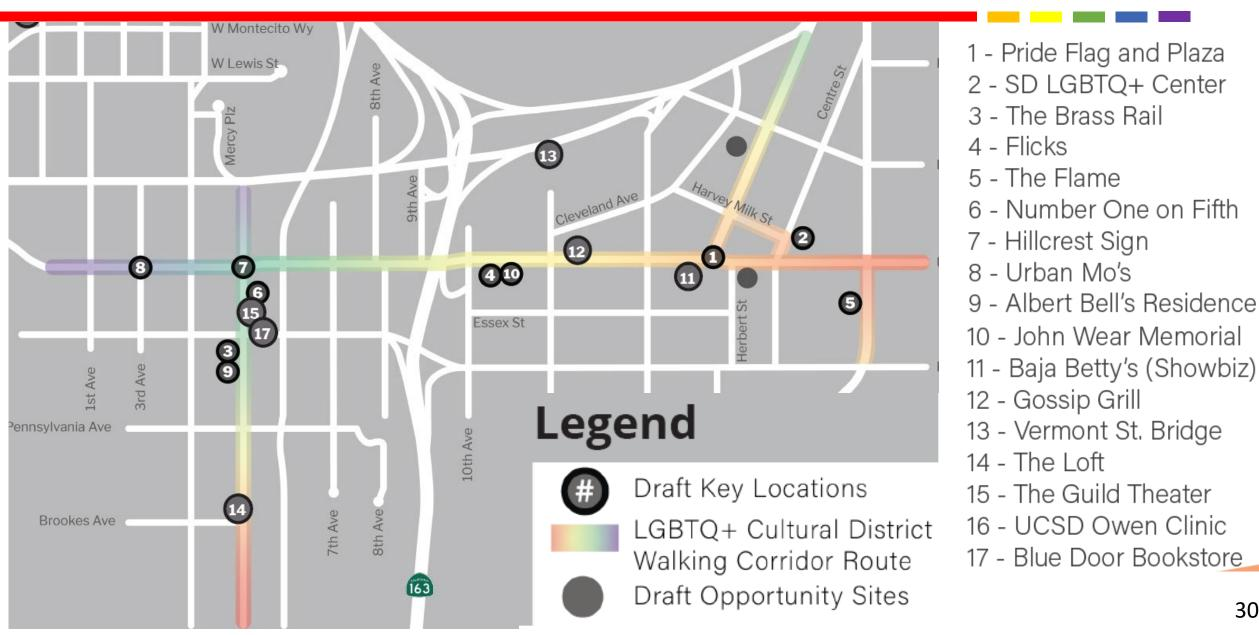
- Artwork
- Buildings
- Streetscape
- Signage



SD



LGBTQ+ Cultural Walking Corridor

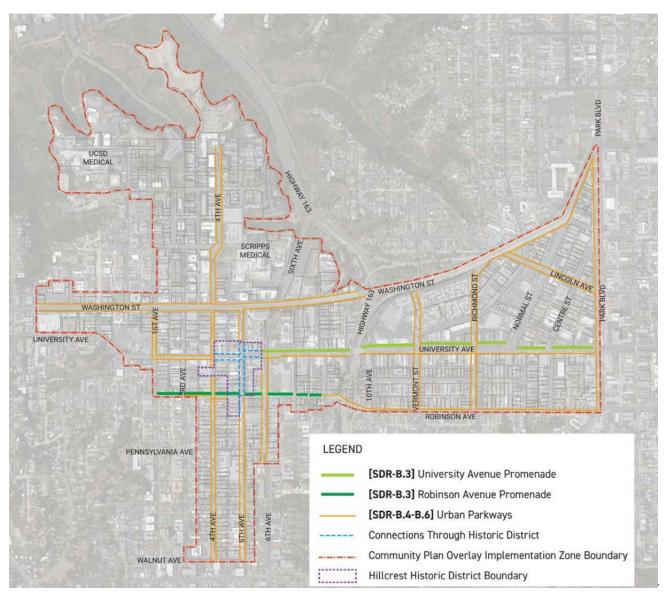


30

Implementation

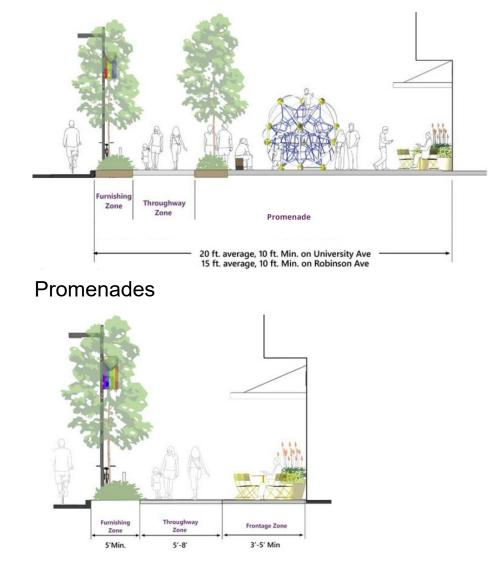
- ✓ General Regulations for Public Spaces & Promenades
- Public Spaces
- University and Robinson Avenue Promenades
- Vrban Parkways

SD) PLAN HILLCREST



- ✓ General Regulations for Public Spaces & Promenades
- Public Spaces
- University and Robinson Avenue Promenades
- Vrban Parkways

SD) PLAN



Urban Parkways

Hillcrest Historic District

- Regulations for Contributing Resources
- Regulations for Non-Contributing Resources
- ✓ Height Limit
- ✓ Tower Massing



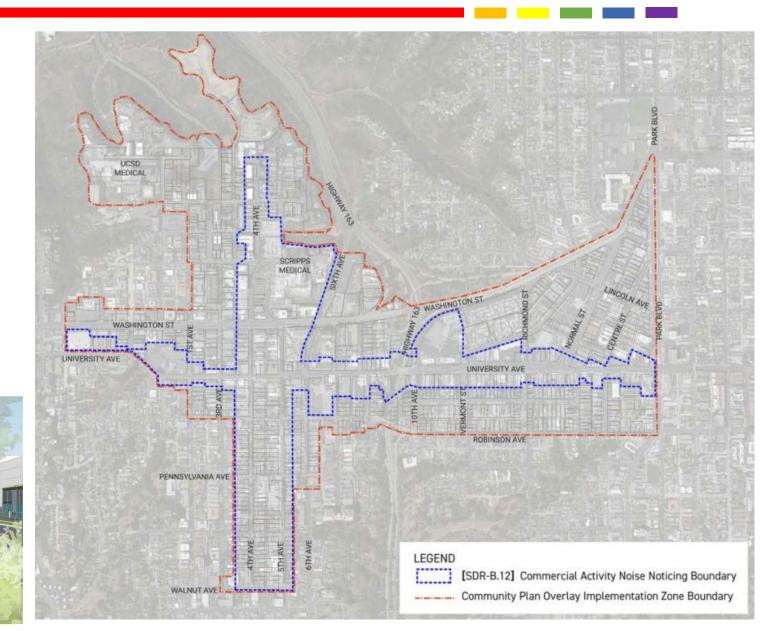


 ✓ LGBTQ+ Interpretive Trail Paving

12 inches wide band of

Multi-colored (min. 3 colors) paving

 Mixed Use – Commercial Activity Noise Noticing



Key Aspects of the Focused Plan Amendment Discussion Draft

Main Updates:

- ✓ Land Use
- ✓ Mobility
- ✓ Urban Design
- ✓ LGBTQ+ Culture
- Implementation

Minor Updates:

- ✓ Economic Prosperity
- Public Facilities, Services & Safety
- ✓ Recreation
- ✓ Conservation
- ✓ Noise
- ✓ Historic Preservation



Next Steps

STARBUCKS

Discussion Draft Feedback

Provide feedback by Friday, November 17th

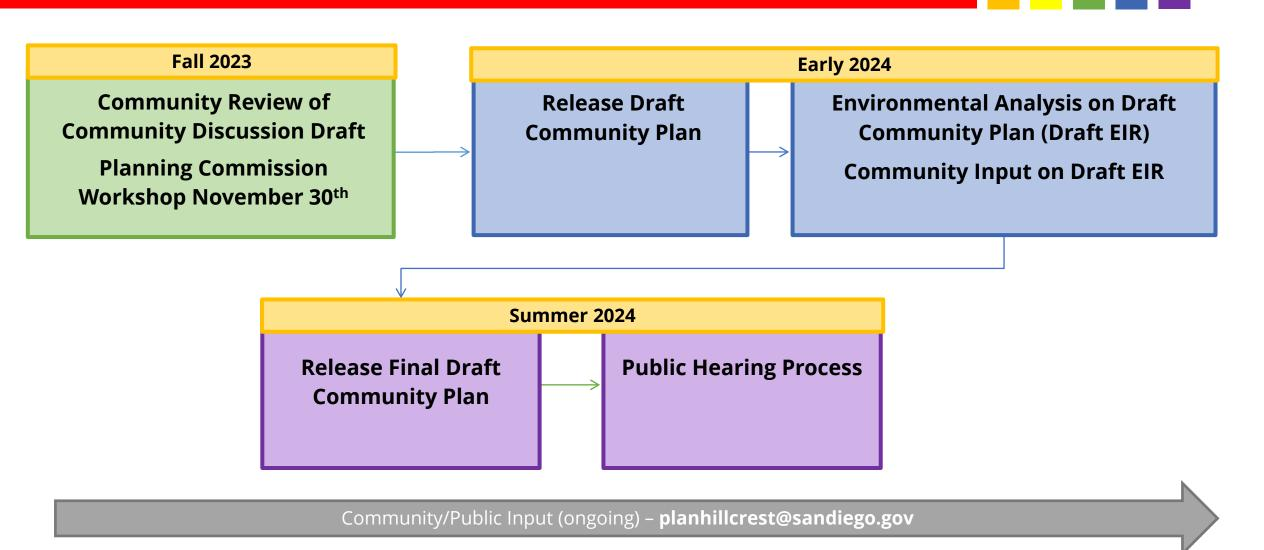
What we have heard so far:

- Increased Density
- Affordable Housing
- Vehicular Circulation
- Bike Safety
- Need for public spaces

- New Housing
- Noise policies
- Inclusive Spaces for the LGBTQ+ Community
- Transit and Connectivity



Remaining Major Milestones





Thank you!

Questions & Feedback?

