# PLAN HILLCREST

#### Hillcrest FPA

**Draft Hillcrest FPA Overview** 



## Introductions



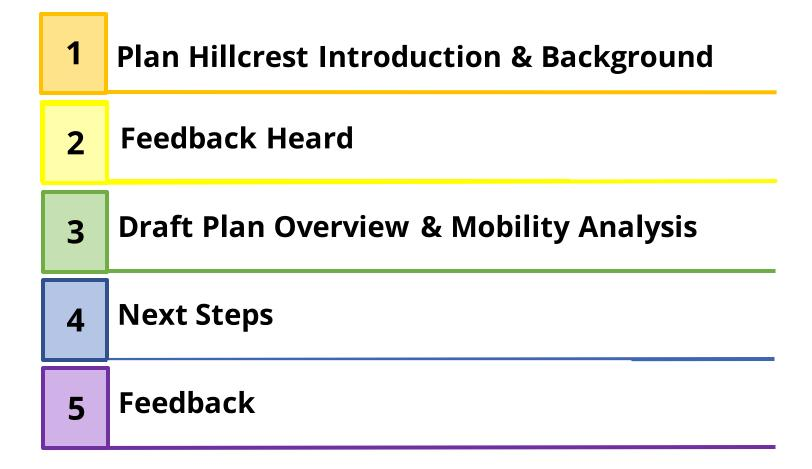
Shannon Mulderig Senior Planner City of San Diego <u>SLMulderig@sandiego.gov</u>



Claudia Brizuela Senior Traffic Engineer City of San Diego <u>CBrizuela@sandiego.gov</u>










# Background

#### 2016 Comprehensive Update

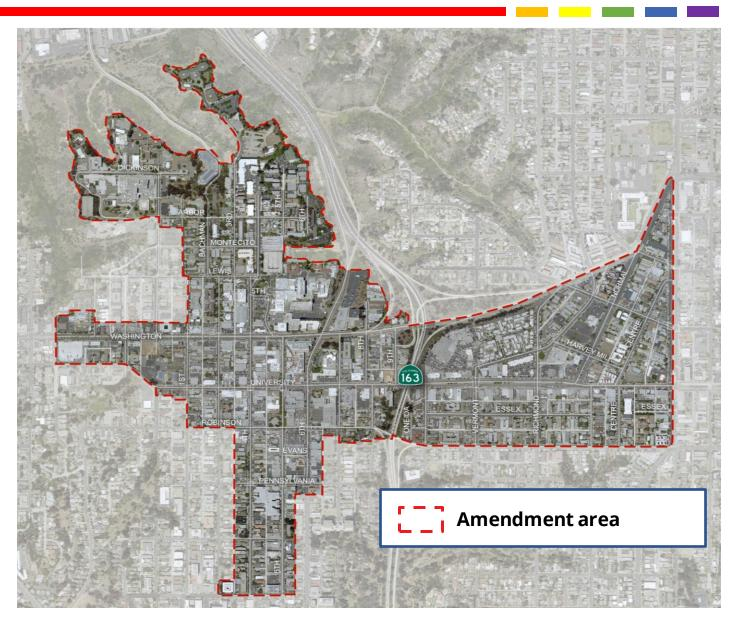
- Compliance with General Plan & Climate Action Plan
- Implemented Citywide Zoning
- Maintained 1988 residential densities





# **Plan Hillcrest Overview**

- Amend the Uptown Community Plan (2016)
- Address the broader Hillcrest Neighborhood
- Identify housing opportunities, and mobility/public space enhancements that connect the community



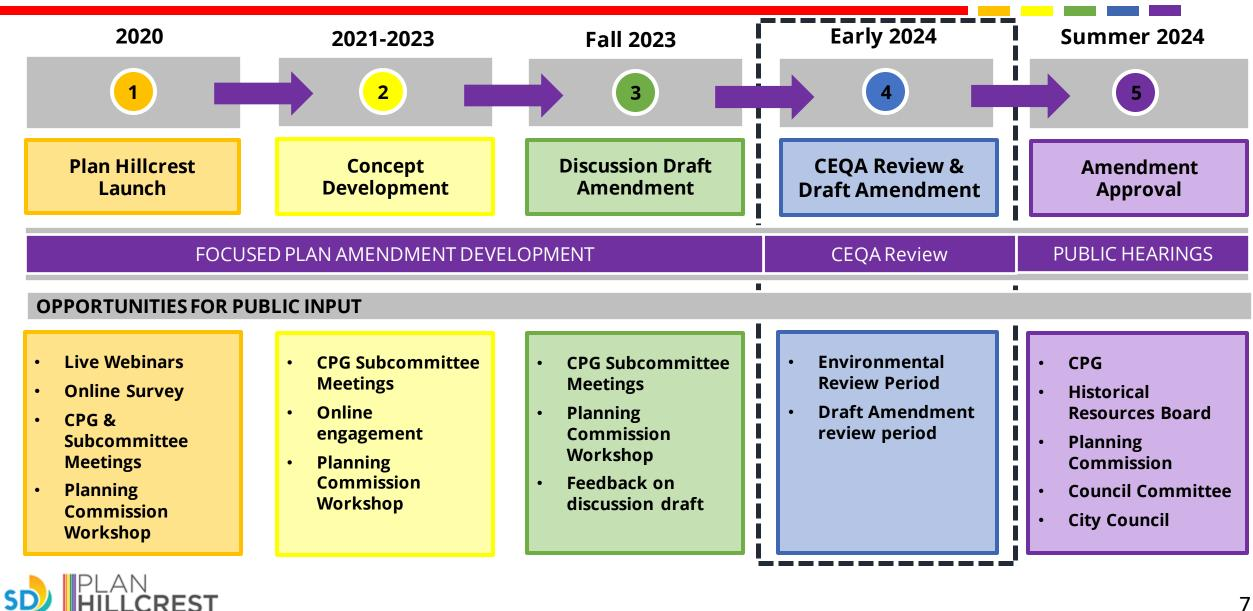
SD PLAN HILLCREST

### **Hillcrest Focused Plan Amendment Objectives**

SD PLAN HILLCREST

Celebrate the Legacy of the LGBTQ+ Community	Create Public Spaces & Parks	Strengthen Connections	Support Local Business	Address Housing Needs	
Preserve historical resources and create inclusive spaces	Connect people to businesses, services, and places to recreate	Make it easier to move around and access	Ensure a thriving and sustainable business district	Increase housing opportunities near transit	
		5			


# **Plan Hillcrest Timeline**



# **Download the Draft**

#### Download: PlanHillcrest.org

- Draft Hillcrest Focused Plan
   Amendment
- Summary of Changes
- Mobility Technical Report
- Rezone Map
- Environmental Impact Report- email comments to planningCEQA@sandiego.gov



# Key Feedback Heard on the Discussion Draft

- Reduced density
- Encouraging Economic Prosperity & Support for Legacy Businesses
- Support for Noise Regulations
- Additional mobility analysis
- Encourage bicycling and transit
- Strengthened SDR's



#### **Uptown Community Plan Elements**

- 1. Introduction
- 2. Land Use
- 3. Mobility
- 4. Urban Design
- 5. LGBTQ+ Culture (NEW)
- 6. Economic Prosperity

- 7. Public Facilities, Services, and Safety
- 8. Recreation
- 9. Conservation
- 10. Noise
- **11. Historic Preservation**
- **12. Implementation**

#### **Key Aspects of the Focused Plan Amendment Draft**

#### Main Updates:


- Updated Land Use for the opportunity for around 17,000 new homes
- New LGBTQ+ Cultural District
- New Supplemental Development Regulations
- Updated Figures for Bicycle, Transit, and Street Networks
- Strengthened policies regarding bicycling and transit

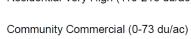


# Land Use

Additional opportunity for around 17,000 new homes

#### **Proposed Land Use Map**



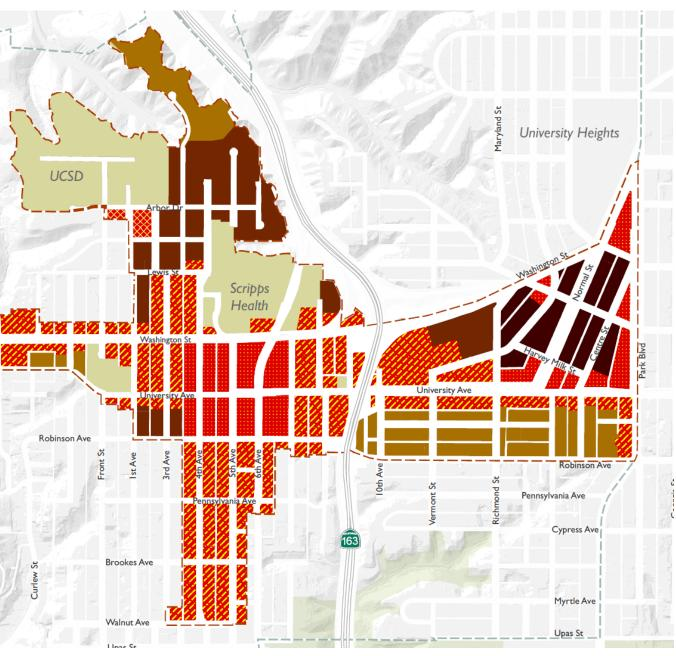




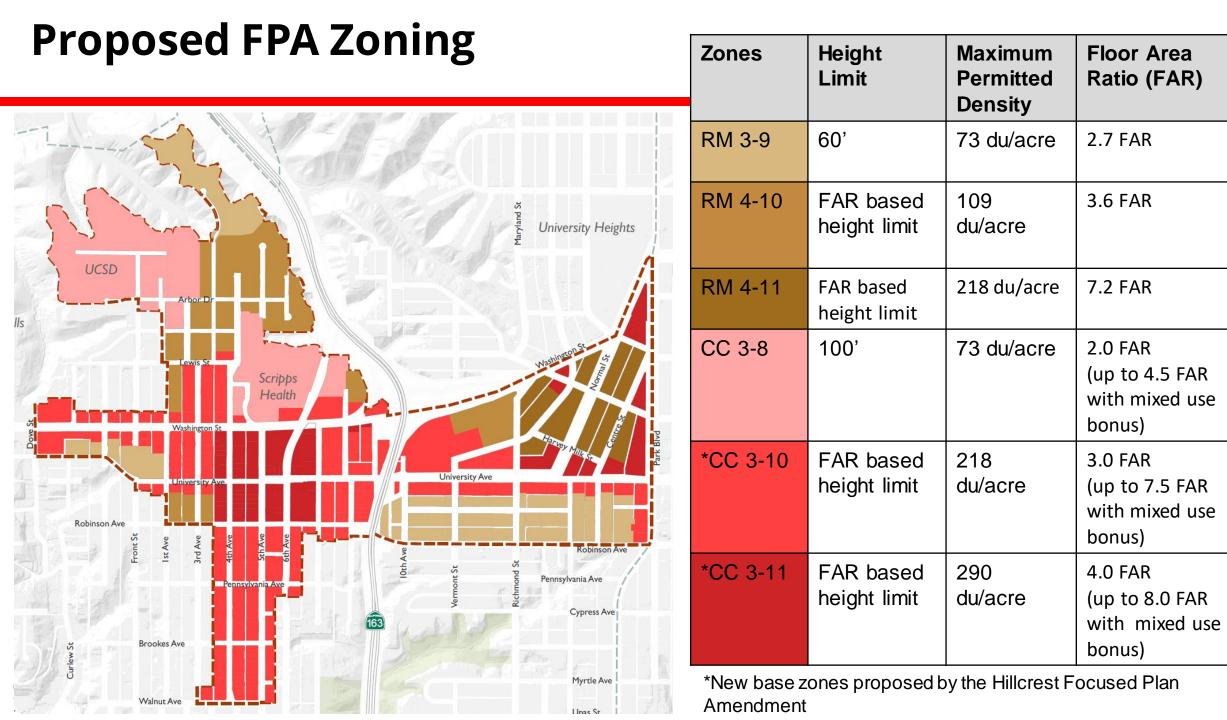
lills

Community Commercial (0-290 du/ac)







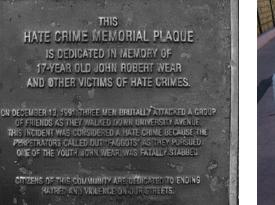


# LGBTQ+ Culture

### \*NEW ELEMENT\*

- History & Culture
- LGBTQ+ Cultural District









#### LGBTQ + CULTURE

- 5.1 LGBTQ+ CULTURAL DISTRICT
- 5.2 HISTORY + CULTURE
- 5.3 OUTREACH + STORIES
- 5.4 INTERPRETIVE ELEMENTS
- 5.5 WALKING CORRIDOR MAP + SITES

blue

5.6 POLICY



# LGBTQ+ Culture

- Interpretive Elements
- Walking Corridor Map
- Policies



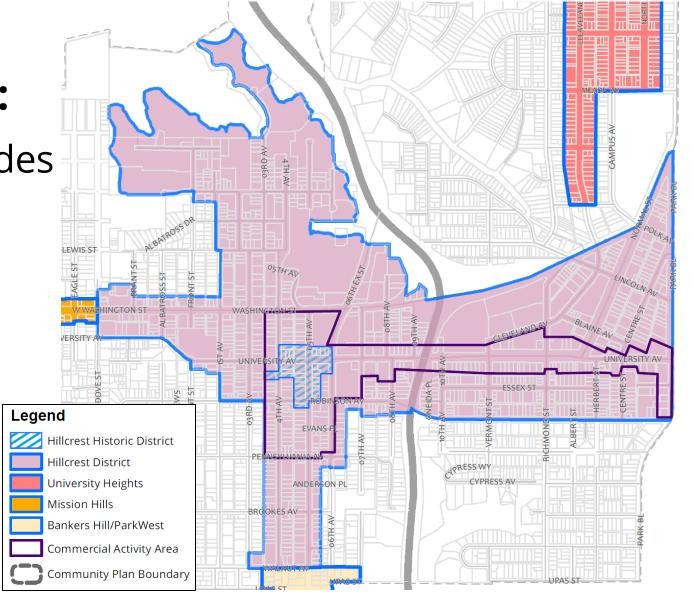


### NEW Supplemental Development Regulations:

- Public Spaces & Promenades
- LGBTQ+Interpretive Trail
- Building Facades
- Historic District

SD) HILLCREST

Commercial Activity Area

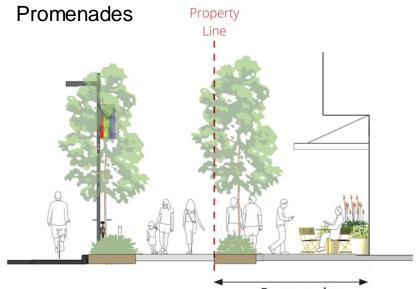


#### 17

## **Community Plan Implementation Overlay Zone**

### Public Spaces and Promenades:

- Public Spaces
- Revised the width requirement for University Avenue and Robinson Avenue Promenades



Promenade 10 ft. Min. on University Avenue 5 ft. Min on Robinson Aveneue







### **Building Facades:**

 Design articulation through texture, material, color, and murals to avoid blank walls



### **Hillcrest Historic District**

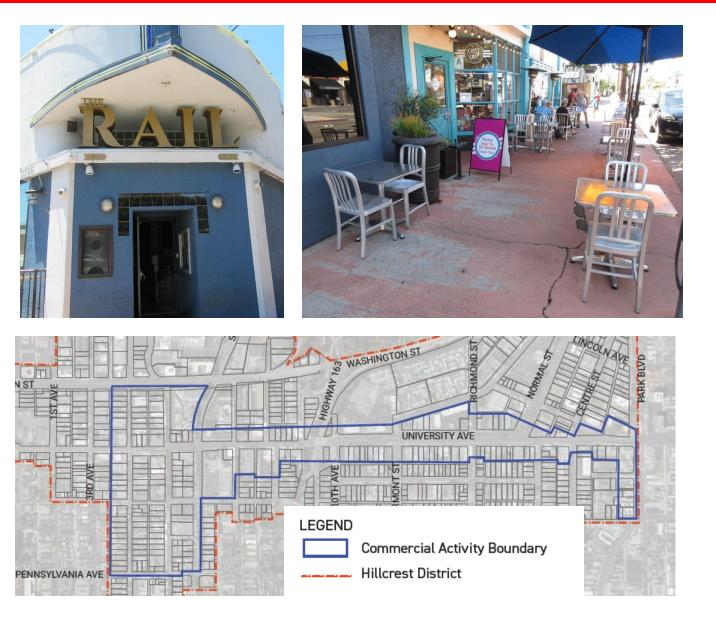
- Height Limit ullet
- Setback & Street Wall **Regulations for Contributing Resources & Non-Contributi** Resources





**3RD AVE** 





### Commercial Activity Area

- Hours of Operation
- Noise Disclosure
- Legacy Businesses

# Mobility

....

1

UnionBank

RATES HOURS

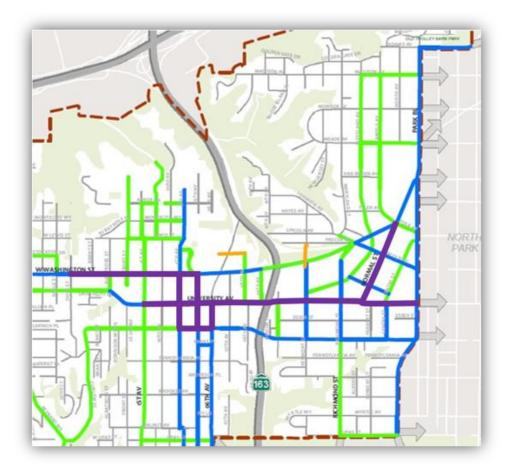
WAY

D

ILE DEVICE.

# Mobility

- Build off existing multimodal connections
- Pedestrian, bicycle, and transit improvements
- ✓ Promote accessible travel
- Acknowledge neighborhood and employment connections





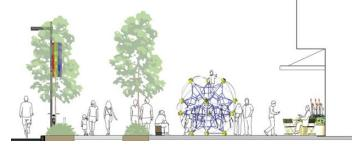
## **Plan Hillcrest Objectives & City Initiatives**





# **Recommended Pedestrian Enhancements**

#### Promenades





Curb Extension / Bulbouts



Pedestrian Refuge



SD PLAN HILLCREST



Continental Crosswalks

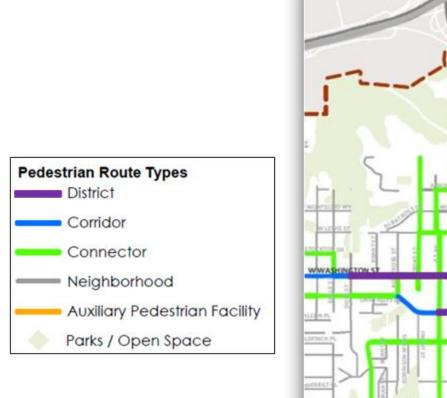


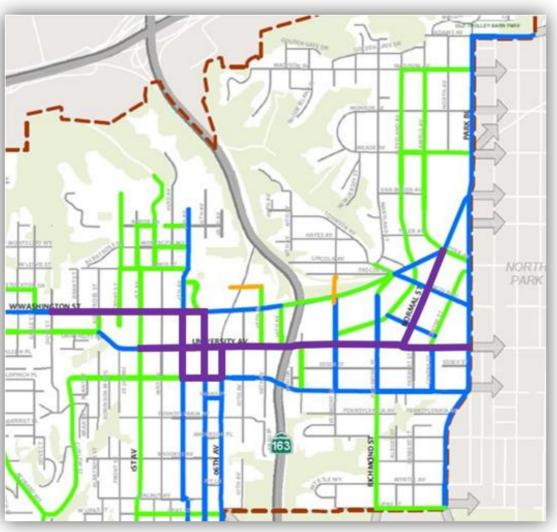


Pedestrian Countdown

Leading Pedestrian Interval

## **Recommended Pedestrian Network**









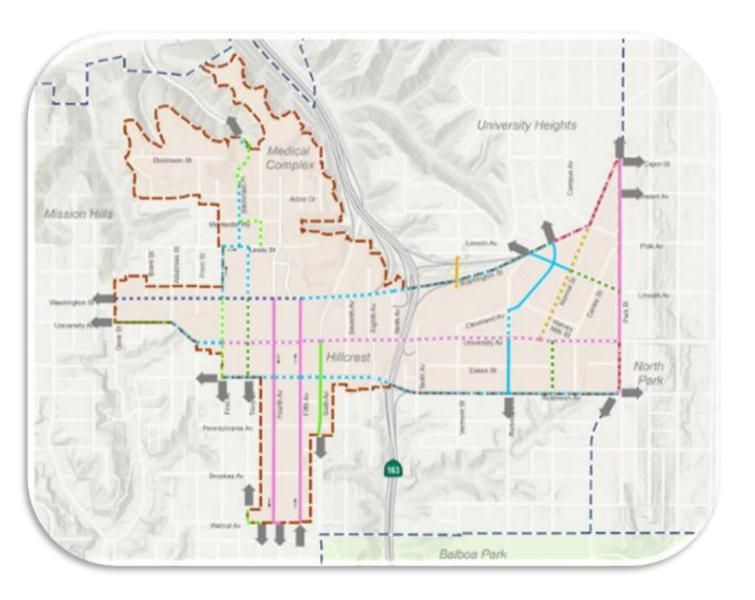




# **Recommended Bicycle Network**

#### **Recommended Bicycle Facility Classifications**

- Class I Bike Path Class II - Bike Lane Class III - Bike Route Class II/III - Bike Lane / Bike Route
  - Class IV Cycle Track (One-Way)
- Class IV Cycle Track (Two-Way)
- Enhanced Class III Bike Boulevard
  - Hillcrest Boundary
  - Community Planning Area Boundaries
  - Bicycle Connection to Neighboring Community





## **Recommended Transit Network**

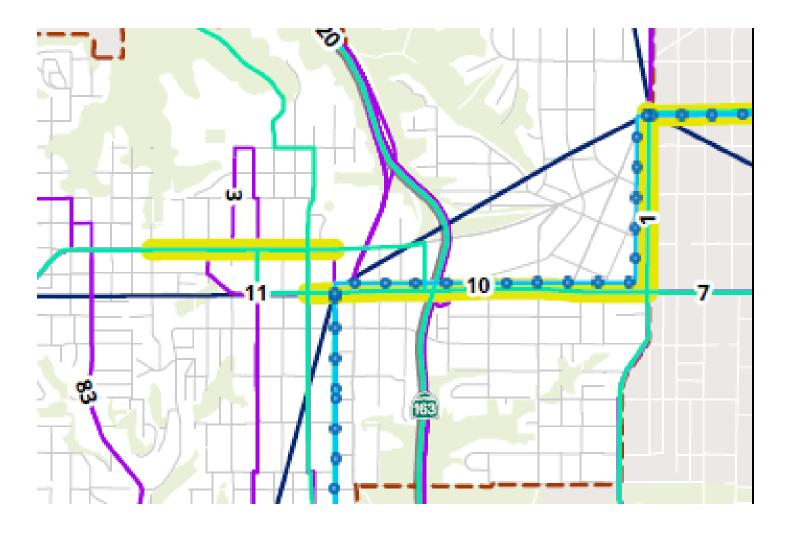
#### LEGEND

 Bus Routes **Dedicated Transit Facilities** SANDAG 2021 (or Current) Regional Plan **Light Rail Routes** ---- Blue Line Green Line **—** Orange Line Coaster Streetcar Next Gen Rapid Transit Commuter Rail Community Plan Boundary Parks / Open Space SANDAG's current 2021 Regional Plan and is

SANDAG'S current 2021 Regional Plan and is subject to change or be modified in subsequent Regional Plan Updates or transit corridor studies.

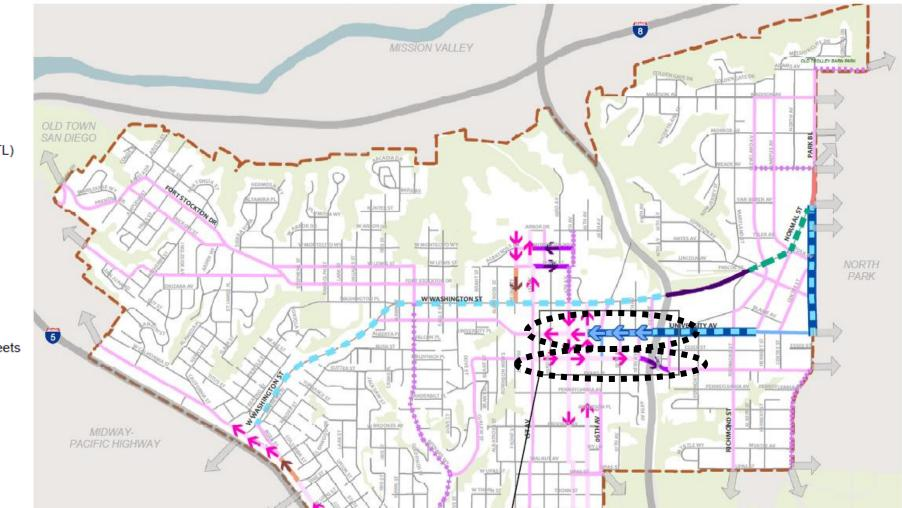
Dedicated Transit Facilities were developed at a planning level and may be refined upon further analysis at the project level of implementation.

SD HILLCREST



## **Recommended Vehicular Network**

#### FIGURE 3-5: PLANNED STREET CLASSIFICATIONS

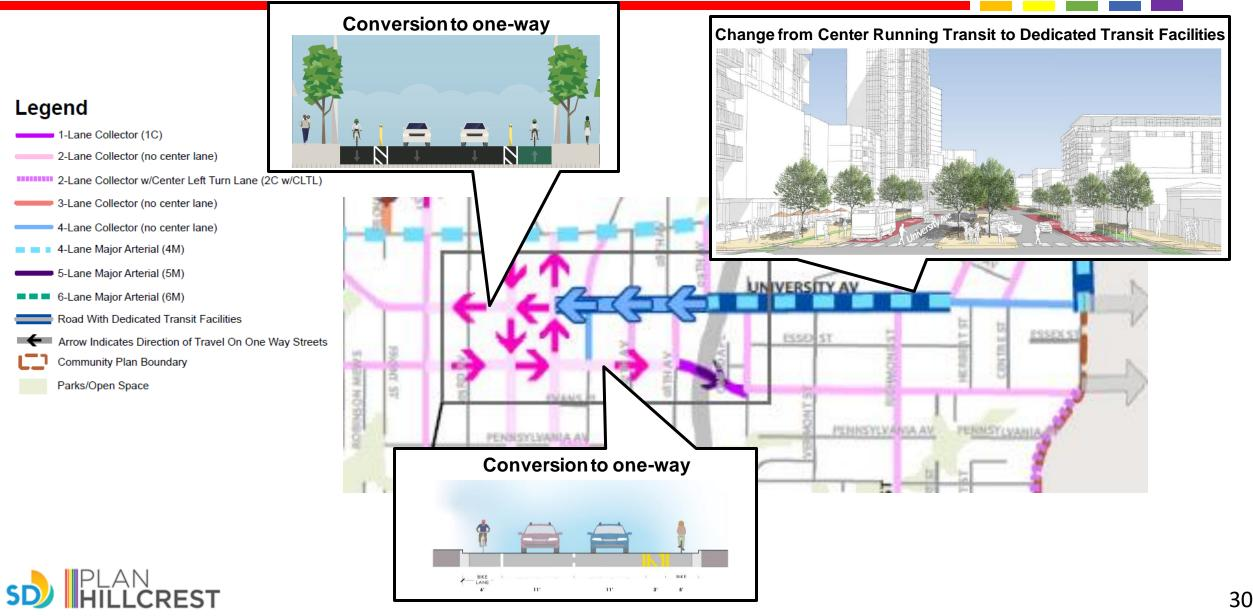


#### Legend

- 1-Lane Collector (1C)
  - 2-Lane Collector (no center lane)
- 2-Lane Collector w/Center Left Turn Lane (2C w/CLTL)
  - 3-Lane Collector (no center lane)
  - 4-Lane Collector (no center lane)
- 🔳 🔳 4-Lane Major Arterial (4M)
  - 5-Lane Major Arterial (5M)
- 6-Lane Major Arterial (6M)
- Road With Dedicated Transit Facilities
- Arrow Indicates Direction of Travel On One Way Streets
- Community Plan Boundary
  - Parks/Open Space

SD HILLCREST

# **Recommended Vehicular Network**



# Analysis

BO beau

HOUSE

19:

RC

# **Active Transportation Analysis - Pedestrian**

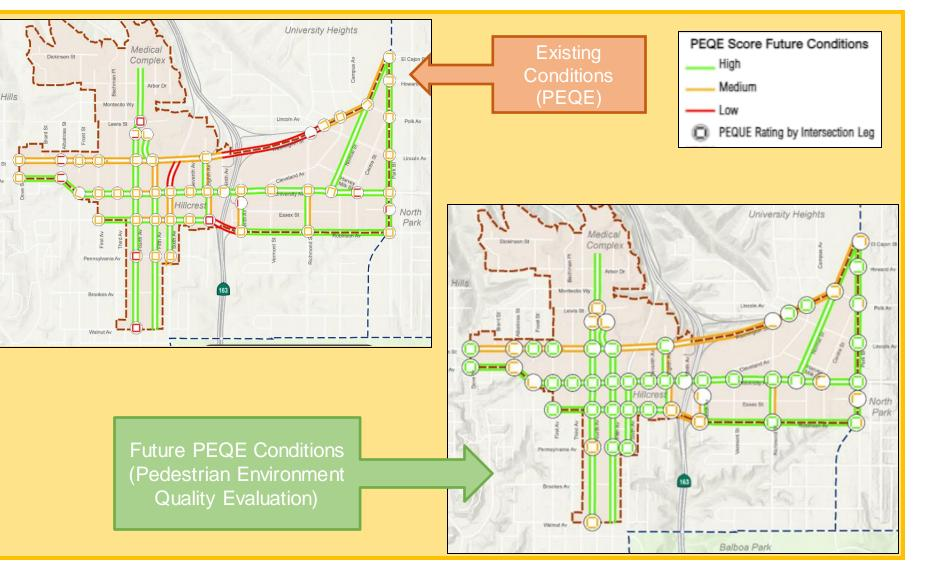
# **Table 6:** Pedestrian EnvironmentQuality Evaluation (PEQE) Scoresby Intersection Crossing Location

PEQE Score	Existing Number of Approaches	Future Number of Approaches	Change in Number of Approaches (+/-)		
High	0	127	+127		
Medium	149	45	-104		
Low	23	0	-23		

#### Table 7: Intersection Pedestrian

PEQE Score	Crossing Legs		
Add Pedestrian Signage (by Crossing Leg)	161		
LPI (by Crossing Leg)	100		
No Turn on Red (by crossing leg)	4		
High-Visibility Crosswalk	36		
Bulbouts	35		
Upgrade Curb Ramp to ADA	16		
New ADA Curb Ramp Installation	3		

SD PLAN HILLCREST



# **Active Transportation Analysis - Bicycle**

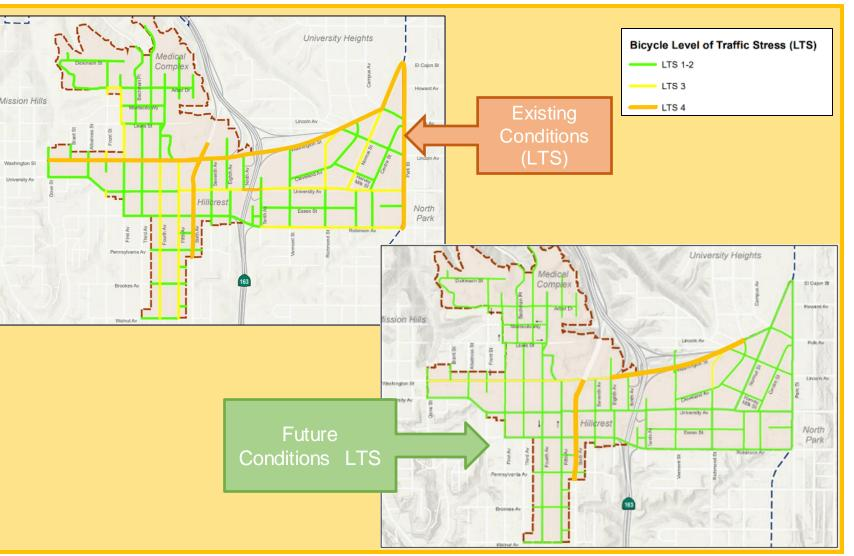
### Table 1: Bicycle Mileage byClassification

Classification	Existing Conditions (Miles)	Planned (miles)
Class I - Bike Path	0.1	0.4
Class II - Bike Lane	1.8	2.9
Class II/III – Bike Lane (SB) / Bike Route (NB)	0	0.1
Class III - Bike Route	2.4	0.6
Class IV - Cycle Track	01	3.1
Bus-Bike Lane	0	0.5
Bicycle Boulevard - Enhanced Class III	0	0.7
Total	4.3	8.3

#### **Table 3:** Implementation Method for Unbuilt Sections of Bicycle Network

Implementation Method	Miles
Travel Lane Removal ("Road Diet")	2.0
No Modifications Needed (e.g., Sharrows and striping without changing lane widths)	1.6
Parking Lane Removal	1.4
Shoulder Conversion	0.5
Lane Width Reduction	0.3

SD PLAN HILLCREST



## Transit Analysis – Transit Speed Along University Avenue

- ✓ Under Existing Conditions bus travel speed of 11-14mph along corridor
- Under Future Scenario without proposed mobility network bus travel speed of 8-12mph along corridor (varies)
- Under Future Scenario
   with proposed mobility network
   bus travel speed of 19mph
   along corridor (consistent)

#### Bus Travel Speed Along University Avenue (Fourth Ave – Park Bl)

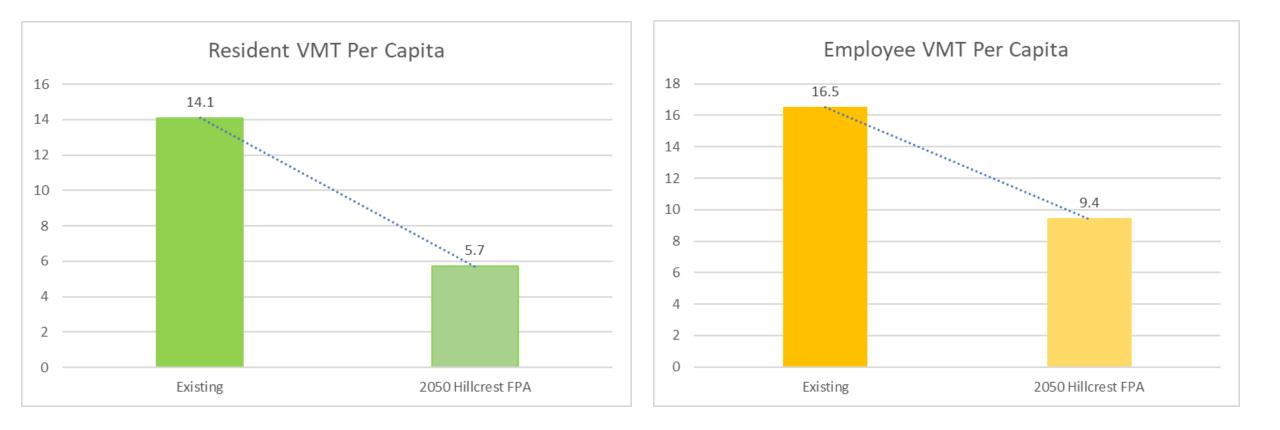
Approach	Exis	ting	Future Conditio		Future Conditions with Proposed Mobility Network		
Approach	AM	PM	AM	PM	AM	PM	
EB	12.4	11.2	11.1	8.1	19.7	19.1	
WB	14.5	13.9	12.9	13	19.6	19.2	
		/					

#### Additional bus reliability improvements with dedicated transit lanes





# Vehicle Analysis - Vehicle Miles Travelled (VMT)





## How does Mobility Network address Objectives?

- ✓ Transit priority on Washington
   Street, University Avenue, and Park
   Boulevard
- ✓ Emergency access provided on University Avenue and Washington Street
- ✓ Accommodates all users
- Planning for increased transit, bicycle and pedestrian use

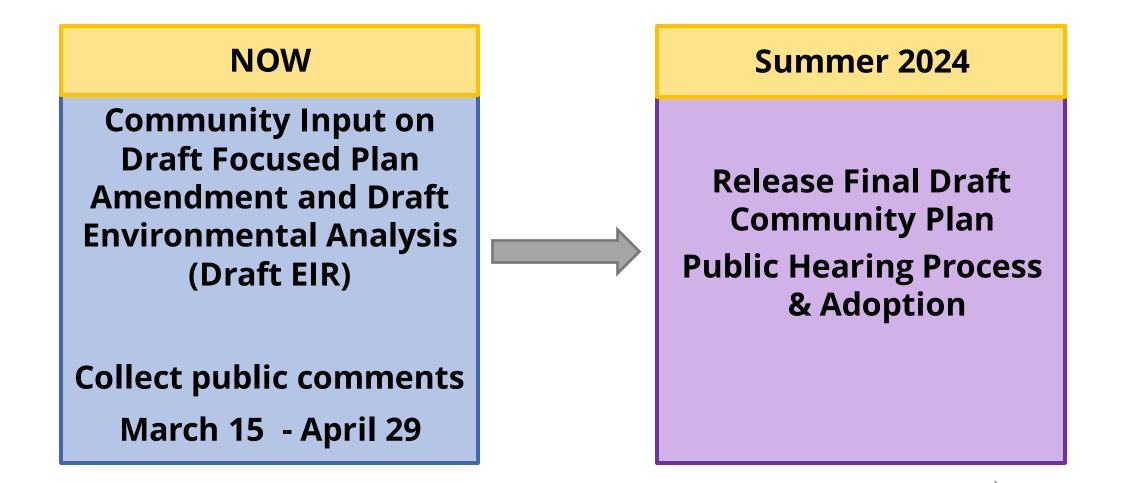
Celebrate the Legacy of the LGBTQ+ Community	Create Public Spaces		Strengthen Connections		Support Local Business		Address Housing Needs	
Preserve historical resources and create inclusive spaces	Connect people to businesses and services		Make it easier to move around and access		Ensure a thriving and sustainable business district		Increase housing opportunities near transit	_



# **Next Steps**

STARBUCKS

# Timeline



Community/Public Input (ongoing) – planhillcrest@sandiego.gov

## **Next Steps**

- April TBD Uptown Planners Plan Hillcrest Ad Hoc Committee
- Tuesday, May 7<sup>th</sup> Uptown Planners Board (Action Item)
- May 30 Planning Commission



# Thank you!

### **Questions & Feedback?**

